
Washington Avenue WIS 20 Reconstruction

(Roosevelt Avenue to West Boulevard) Racine County CAC Meeting #3

Tuesday, October 10, 2017 Room 303, Racine City Hall



Agenda

- 1. Introductions
- 2. Citizen Advisory Committee (CAC)
- 3. Project Overview
- 4. Purpose & Need
- 5. Potential Improvements
- 6. Streetscape Concepts
- 7. Schedule
- 8. Comments and Questions




Citizen Advisory Committee

NAME	REPRESENTING	ADDRESS
MR. MATT SADOWSKI	CITY OF RACINE, CITY DEVELOPMENT	730 WASHINGTON AVENUE
MR. TOM MOLBECK	CITY OF RACINE, PARKS	800 CENTER STREET
JIM SPANGENBERG	JOHNSON FURNITURE/WEST RACINE BUSINESS ASSOCIATION	3219 WASHINGTON AVE
LATINA VEAL	WALGREENS	4810 WASHINGTON AVE
ERIC ENNOCENTI	CVS	1122 W BOULEVARD
PERRY OKSIUTA	RACINE CYCLERY	4615 WASHINGTON AVE
PASTOR POPPE	GRACE LUTHERAN CHURCH	3700 WASHINGTON AVE
FRANK D'ACQUISTO	D'ACQUISTO MOTORS	1202 LATHROP AVE
DAVID SCHOBER	DAVITA DIALYSIS	8818 W 6TH ST
GINA SORENSON	US BANK	4701 WASHINTGON AVE
ROBERT BELLIN	WISDOT SE-REGION, PROJECT MANAGER	141 NW BARSTOW STREET
JOHN ROONEY	CITY OF RACINE, PROJECT MANAGER	730 WASHINGTON AVENUE
BHUPENDRA BISTA	CONSULTANT, PROJECT MANAGER	126 N. JEFFERSON ST.
TOMLYNCH	CONSULTANT, PUBLIC RELATIONS	910 W. WINGRA DRIVE
JILL BOYD	WEST RACINE BUSINESS ASSOCIATION	
MISSIE MAULDIN	WEST RACINE BUSINESS ASSOCIATION	
CHRIS CHVILICEK	WILSON FUNERAL HOME/WRBPA	
BEN LEHNER	CITY DEVELOPMENT	
BISHOP JOSEPH BUCKLEY	PASTOR OF HOUSE PRAYER	
JOHN DRZEWIECKI	AVENUE PET SHOPPE	
NICHOLE MAUER	MAUER HOME SCHOOL	
JEFF SIUTA	WEST RACINE DESIGN GROUP	
NANCY SIMONSON	WEST RACINE BUSINESS ASSOCIATION	

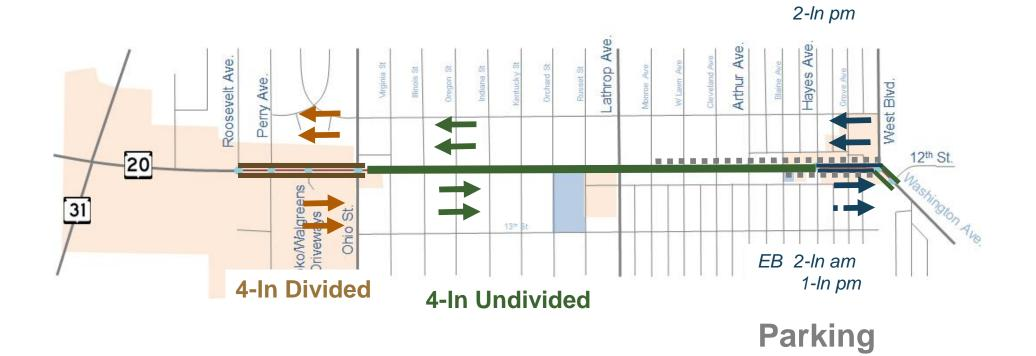


Role of Citizen Advisory Committee


- Inform project team of corridor conditions and considerations
- Provide feedback to project team on possible geometric alternatives
- Provide feedback to project team on possible aesthetic treatments

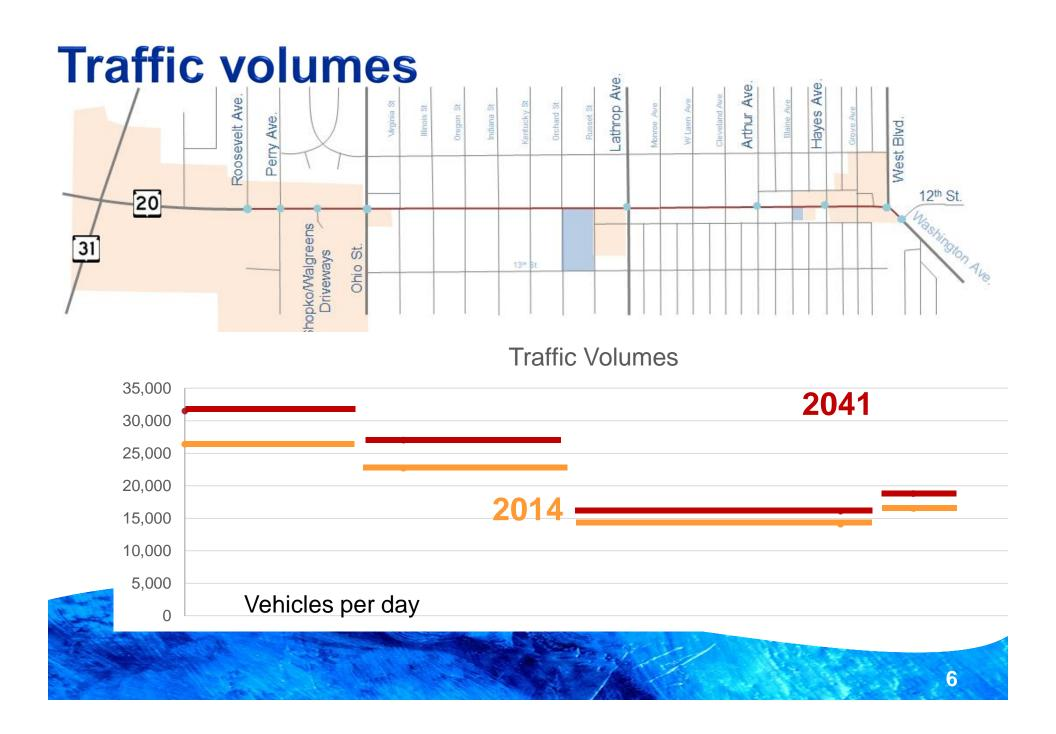


Facility type



WB 2-In am






2041 No-Build PM traffic operations



SideroadFFDCDFWIS 20AABAAC

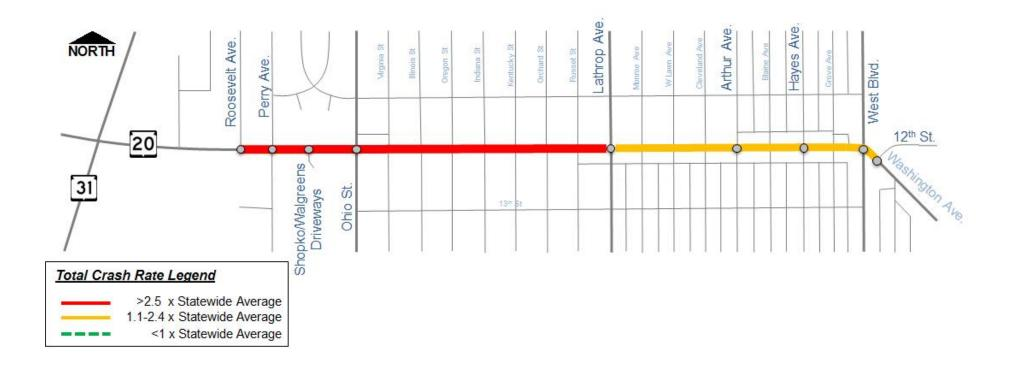



Pavement Condition






Total Crashes






Objectives for WIS 20 Improvements

- 1. Address pavement age and condition
- 2. Provide acceptable traffic operations
 - § Address crash causes
 - § Left turn lanes
- 3. Access modifications
- 3. Provide accommodations for all users
- 4. Minimize business parking impacts to the extent possible

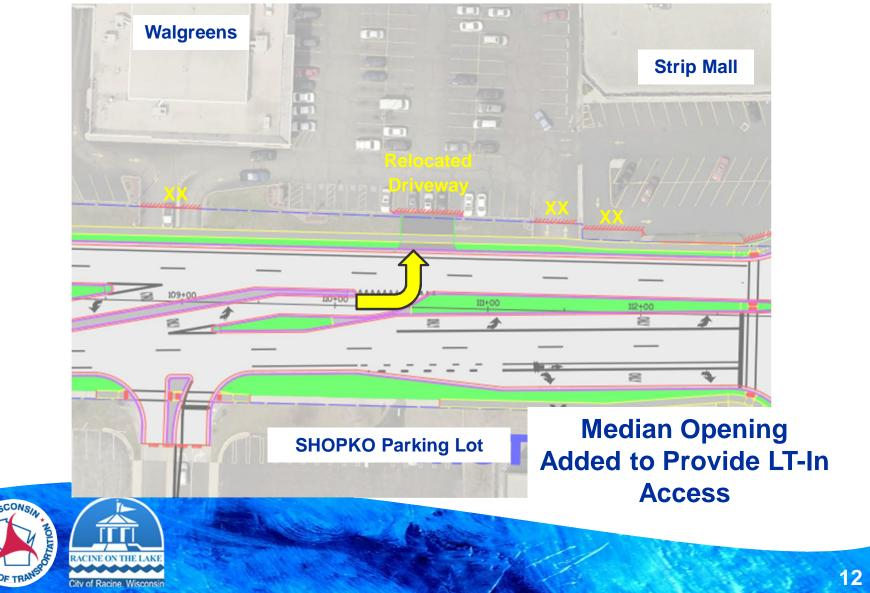


Changes after CAC 2

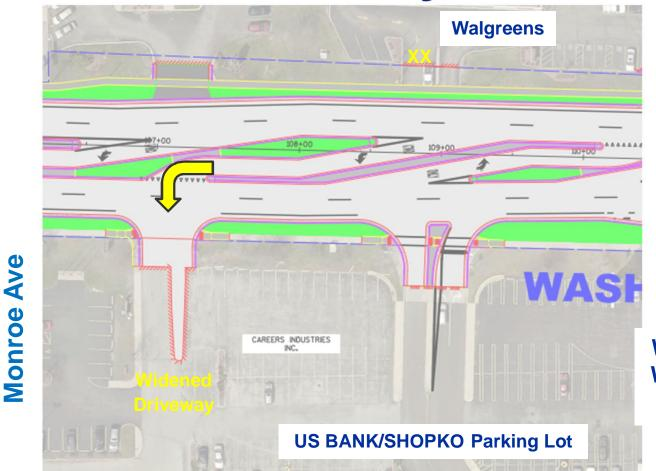
- Added LT-In Median Opening on WIS 20 for Walgreens and Strip Mall
- 2. Widened US Bank/Shopko Driveway
- 3. Revised Median Opening at Ohio Street (Across from Strip Mall Alley)
- 4. Evaluated Bump-Out Options between Blaine Avenue and Grove Avenue



Median Opening on WIS 20



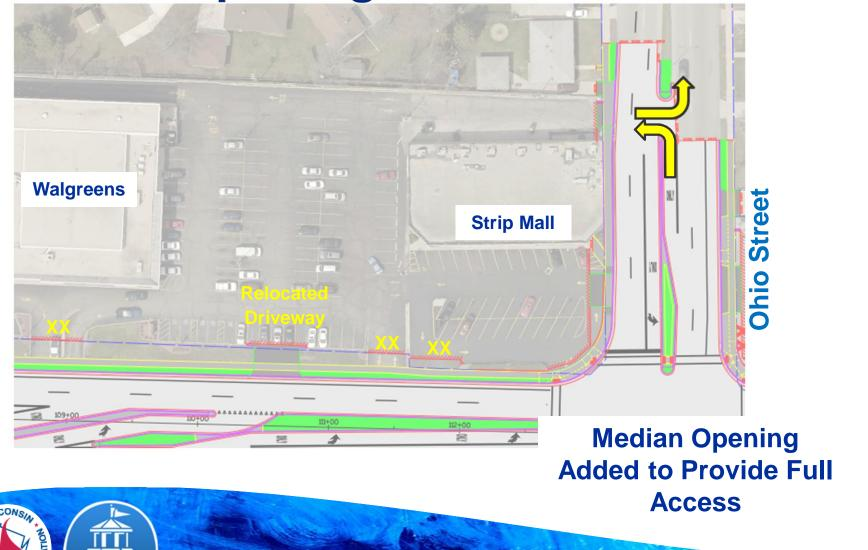
Widened Driveway, LT-In Access



West Driveway was Widened to Provide LT-In Access





Median Opening at Ohio Street



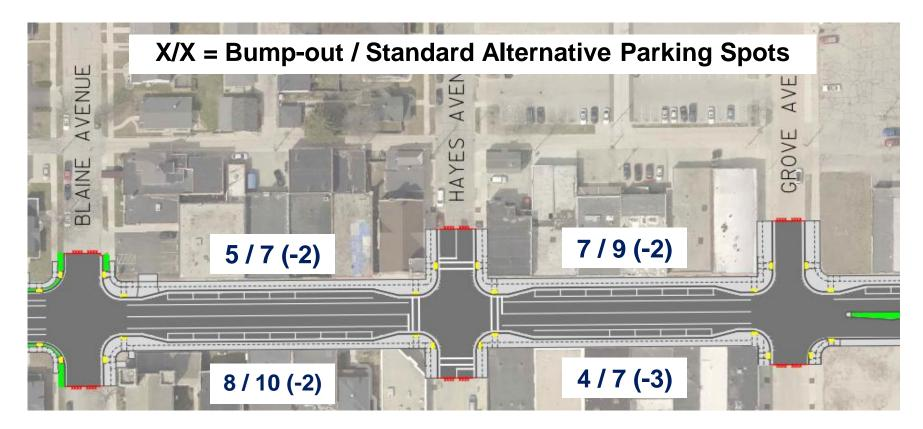
14


Bump-Out Option 1



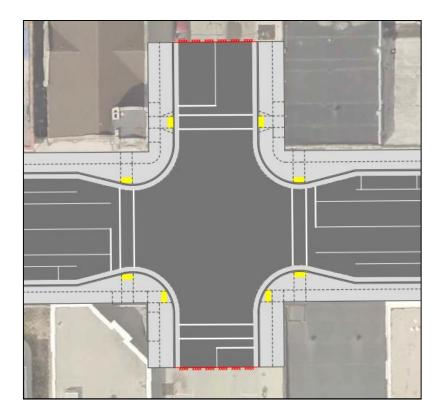


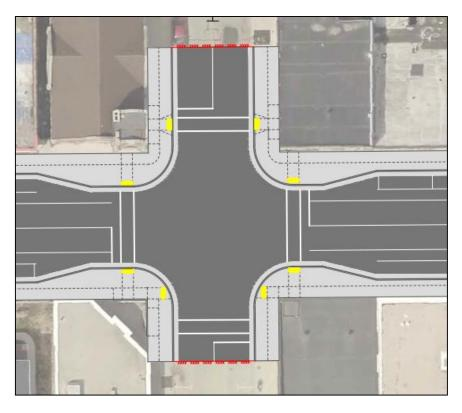
Bump-Out Option 2






Bump-Out Layout Details







Option 1 No Tangent Option 2 Tangent Before Taper



Other Considerations and Comments




Typical Sections

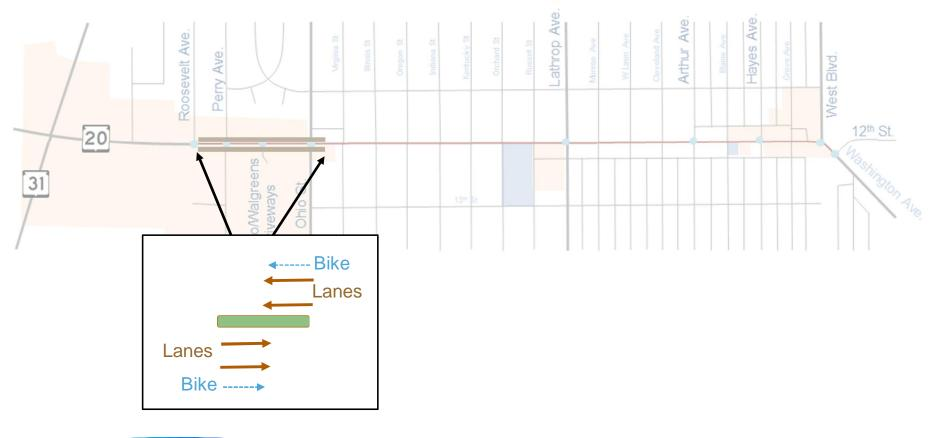



Mainline Typical Sections

- 1. The mainline typical sections considered are outside of the intersection areas (e.g., no turn lanes).
- 2. Proposed Typical Sections includes the following:
 - § Provision of multimodal accommodations
 - § Bike and pedestrian accommodations
 - § Lane and median widths
 - § Desirable vs minimum standards
 - § On Street Parking

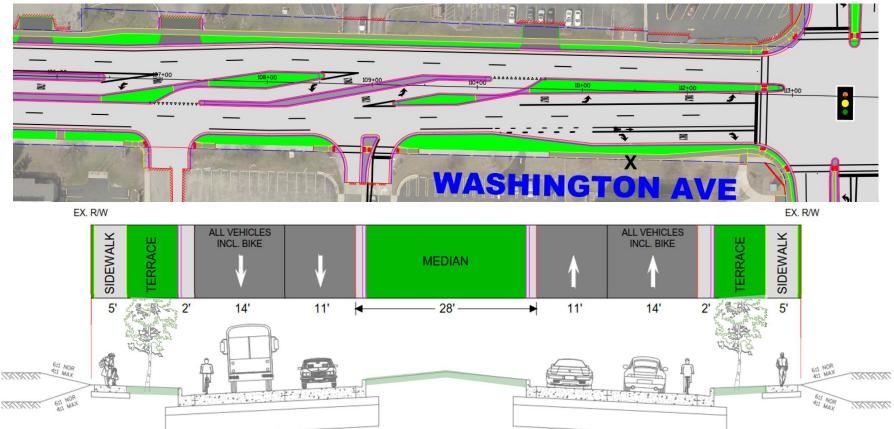


Roosevelt Ave to Ohio Street





Roosevelt Ave to Ohio Street

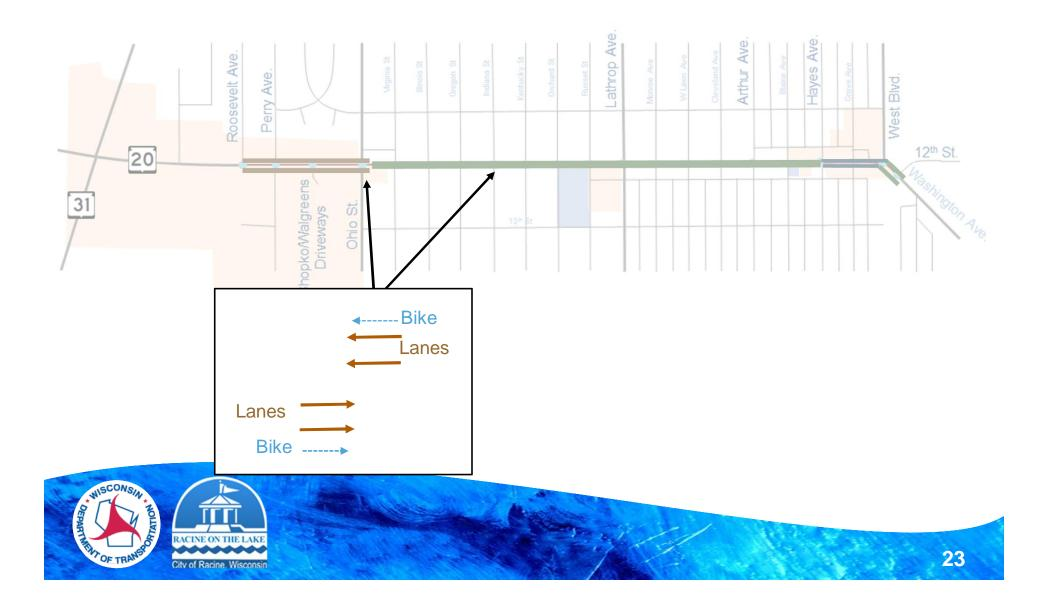


4-Lane Divided with Bike Accommodation

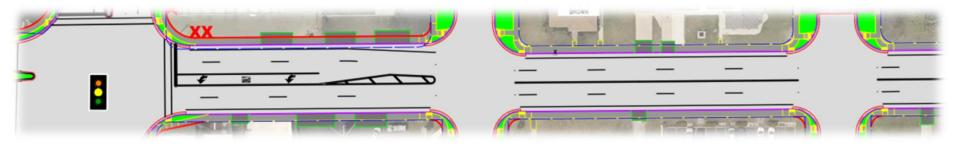
11-Foot Travel Lanes 28-Foot Median No Parking

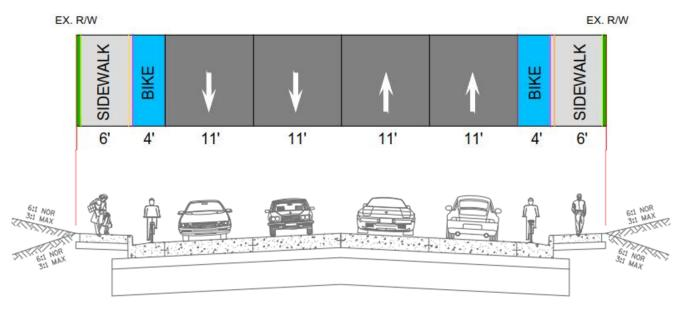


Ohio Street to Indiana Street




Ohio St to Indiana St





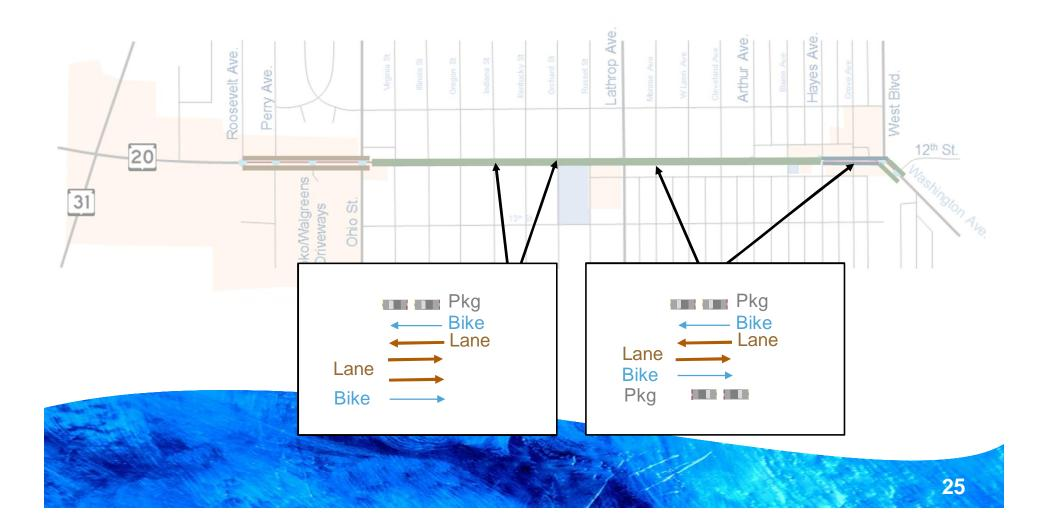
4-Lane Undivided with Bike Accommodation



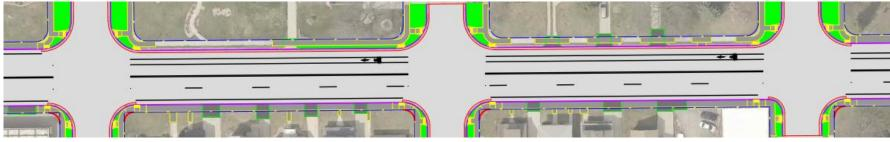
Proposed Typical Sections

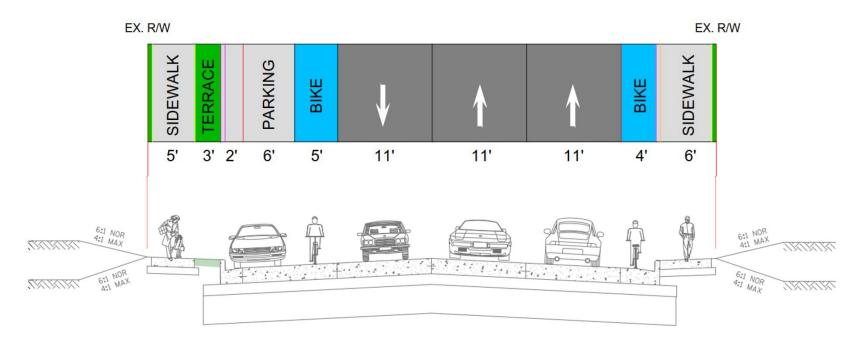
Indiana St to Orchard St

Monroe Ave to Grove Ave




Indiana St. to Orchard St.



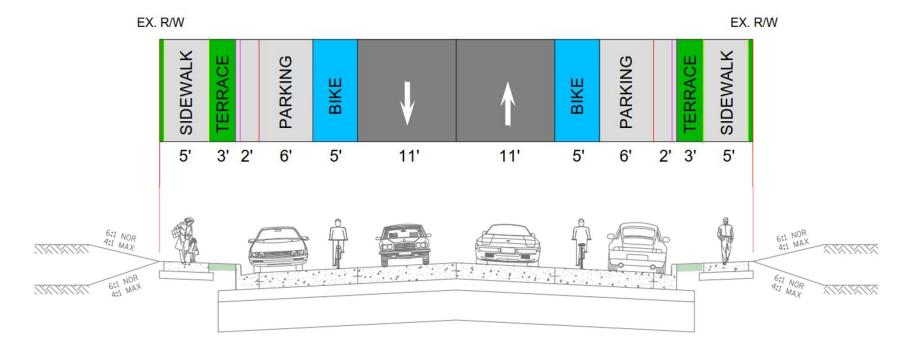


3-Lane Undivided with Bike Accommodation




Monroe Ave. to Grove Ave.

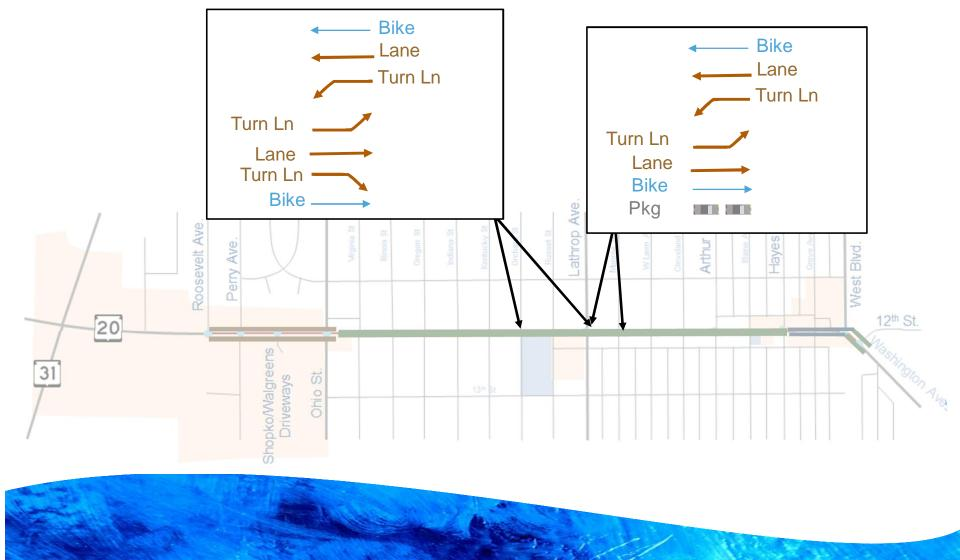




2-Lane Undivided with Bike Accommodation



Orchard St to Monroe Ave



Orchard Street to Monroe Avenue



EX. R/W

SIDEWALK

5'

6:1 NOR 4:1 MAX

6:1 NOR 4:1 MAX

ERRACE

2' 3'

PARKING

6'

BIKE

5'

11'

+

2 to 3 - Lane Undivided with Bike Accommodation

• 11-Foot Travel Lanes

Parking

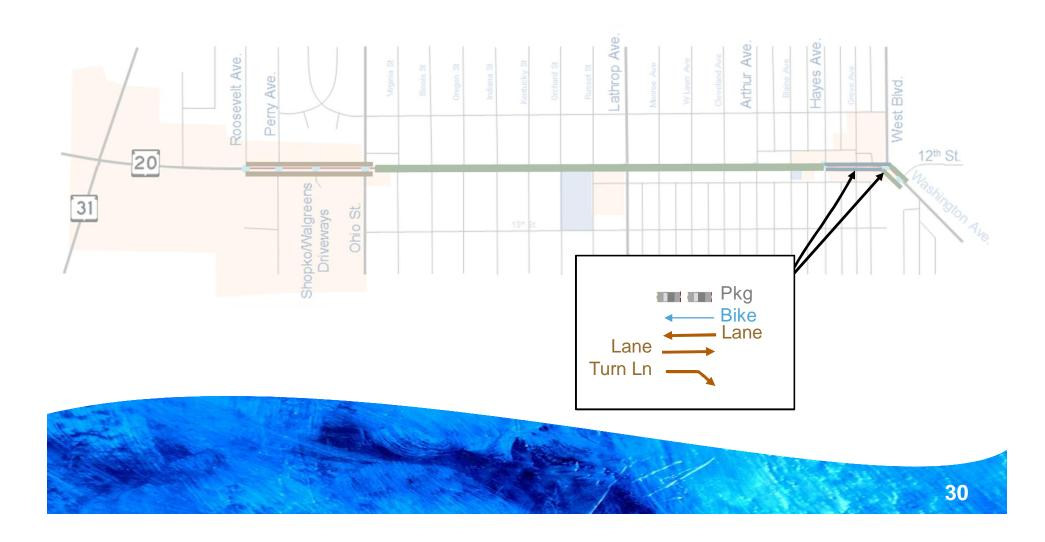
- **§ Orchard to Lathrop**
 - No both sides
- **§ Lathrop to Monroe:**
 - No north side
 - Yes south side



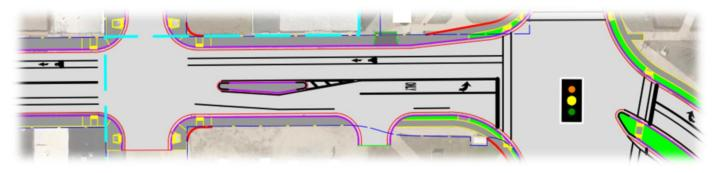


NKIKIK

Grove Ave to West Blvd

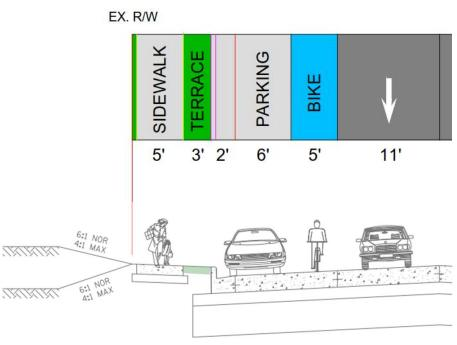


Grove Ave to West Blvd




2-Lane Undivided with Bike Accommodation

- 11-Foot Travel Lanes
- Parking on north side
- No Parking on south side

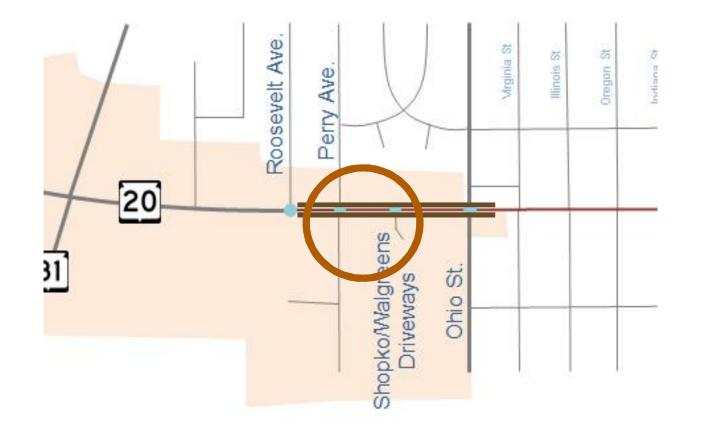





Intersections

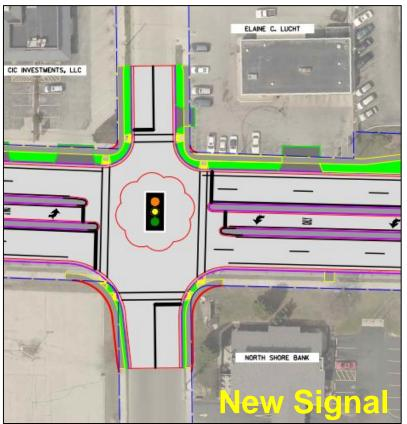


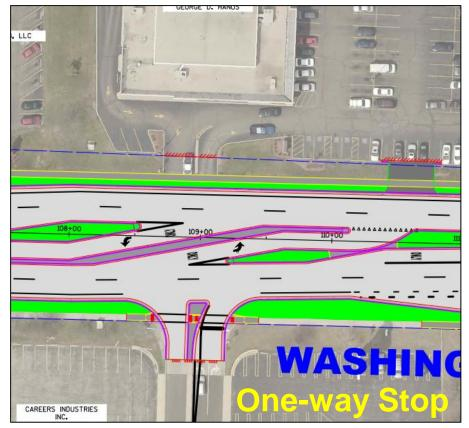
Perry Ave & Shopko/Walgreens Dwy





Perry Ave. & Shopko/Walgreens Dwy





Perry Avenue

Shopko/Walgreens Driveway



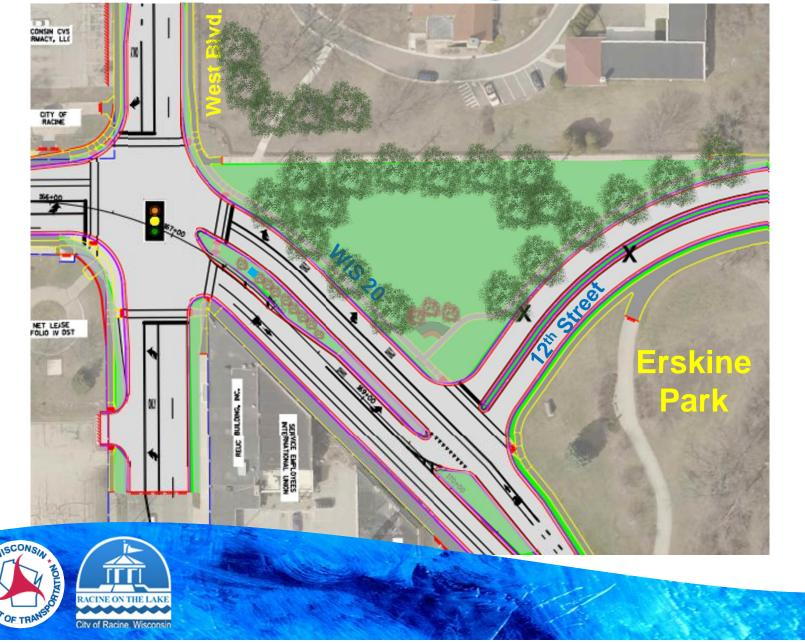
32

12th St./West Blvd/Washington Ave




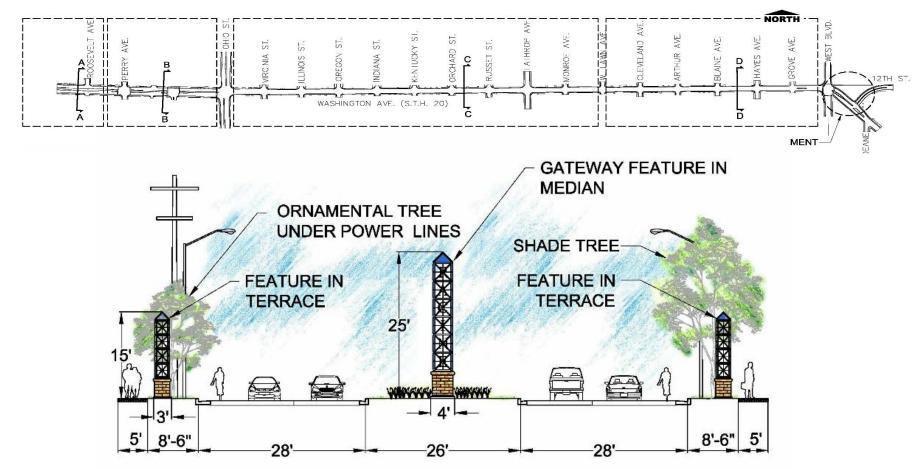


West Blvd/Washington Ave




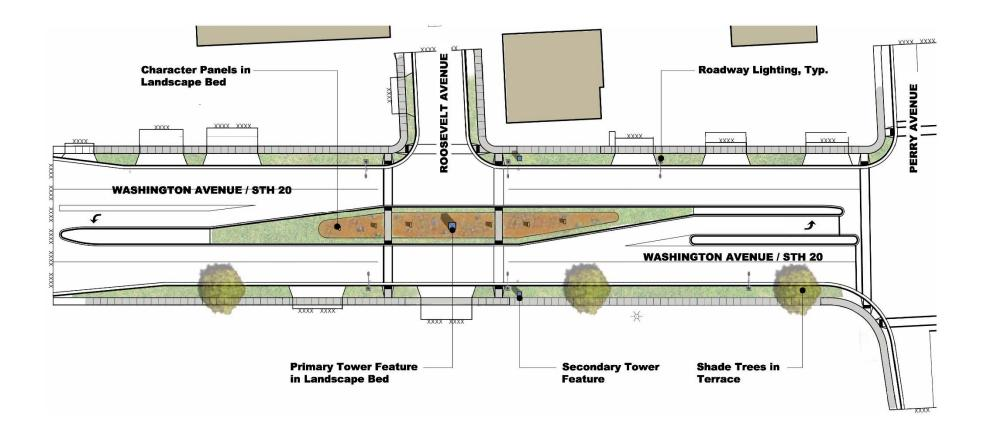
Streetscaping







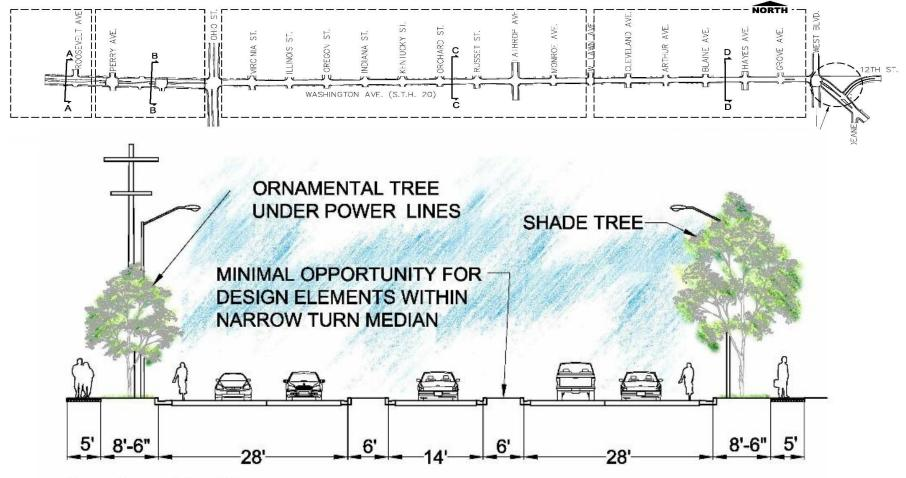
Section A - A






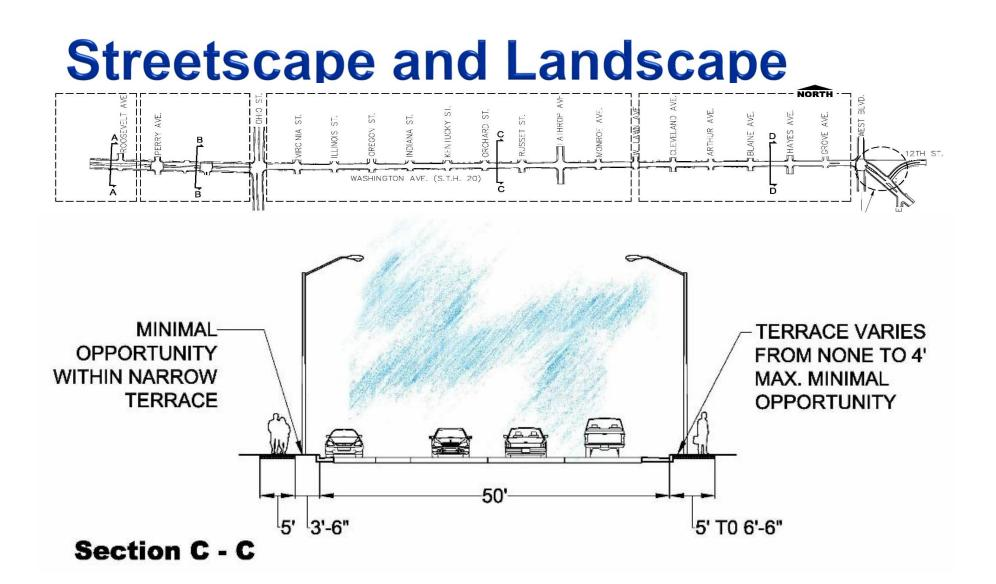





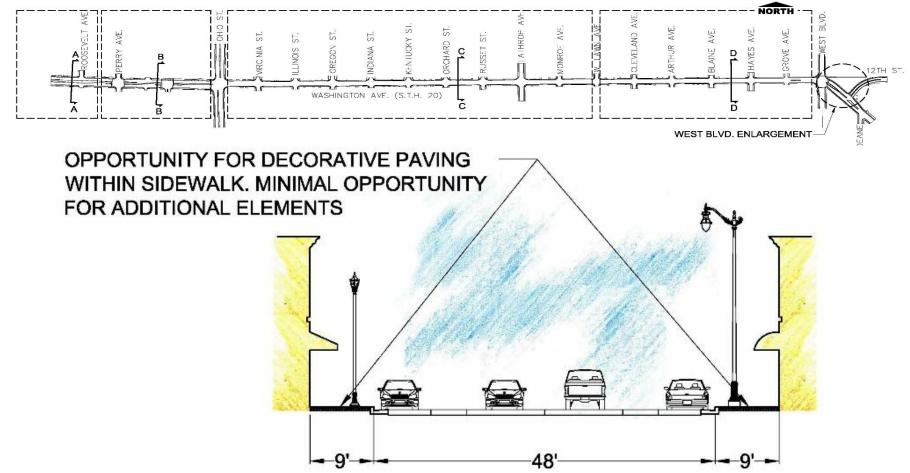


Section B - B




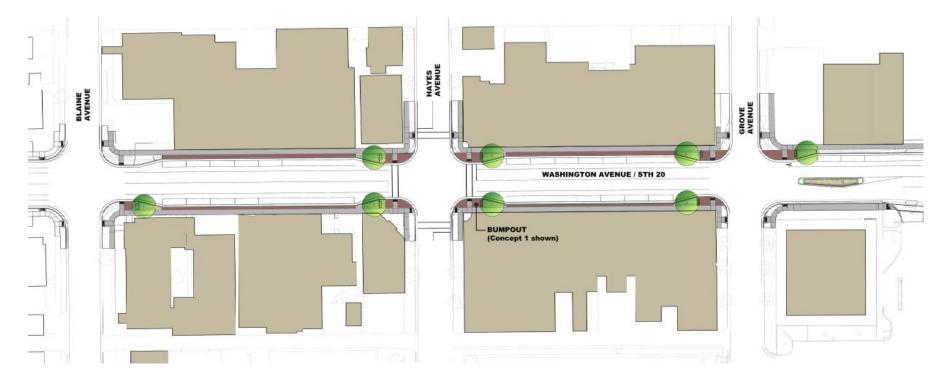







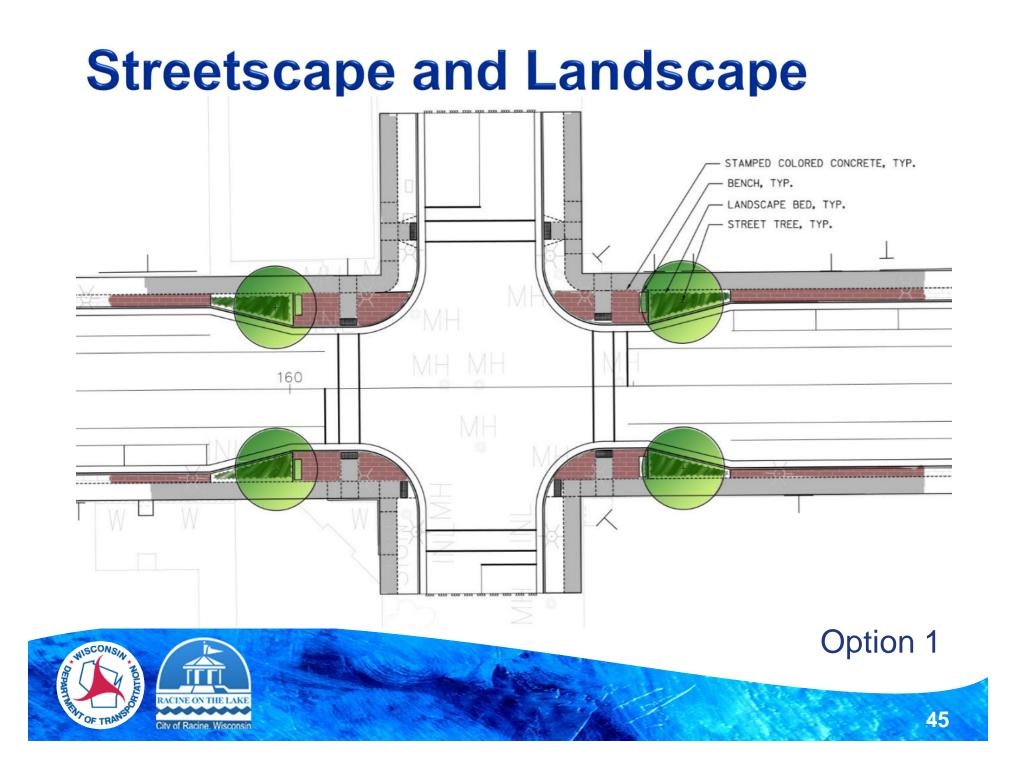
Section D - D

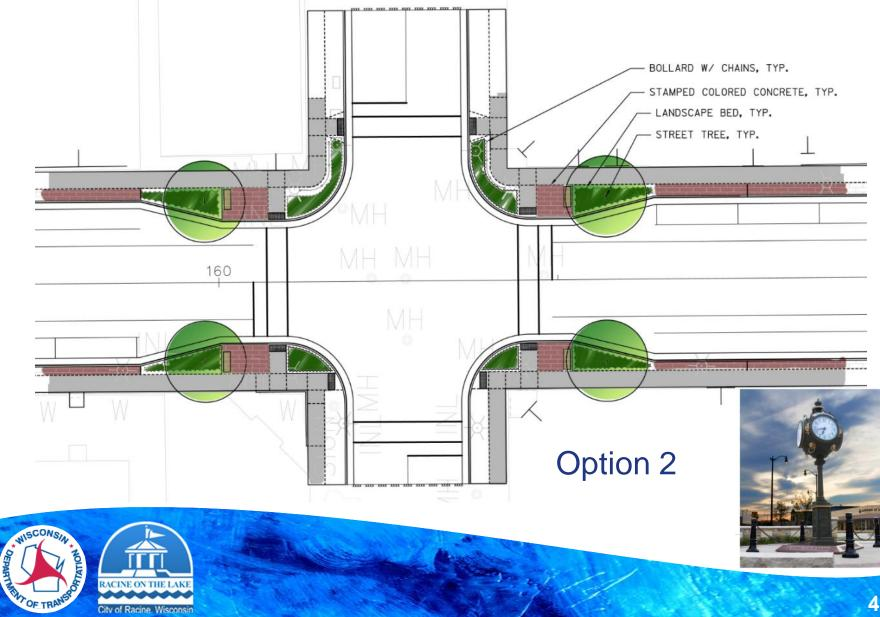





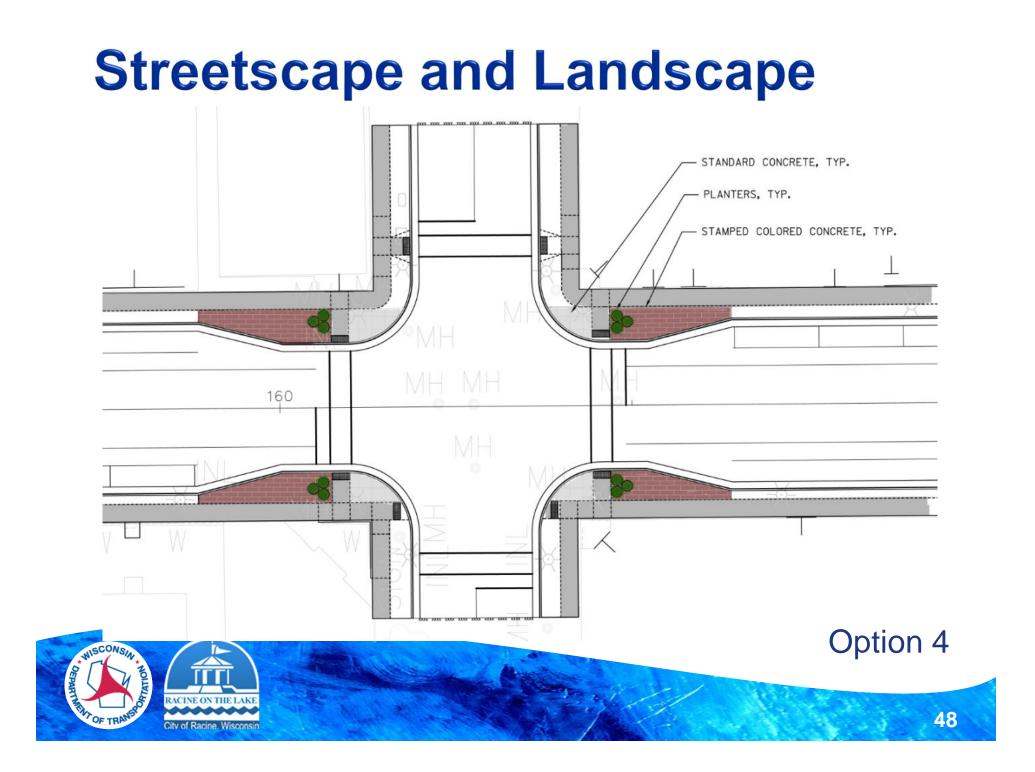
Blaine Avenue to Grove Avenue



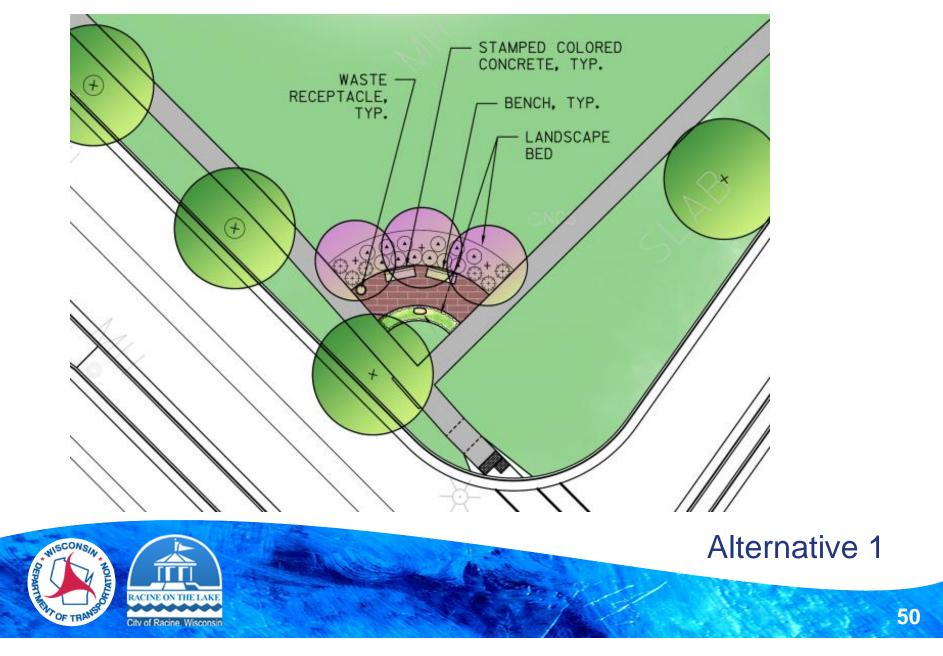


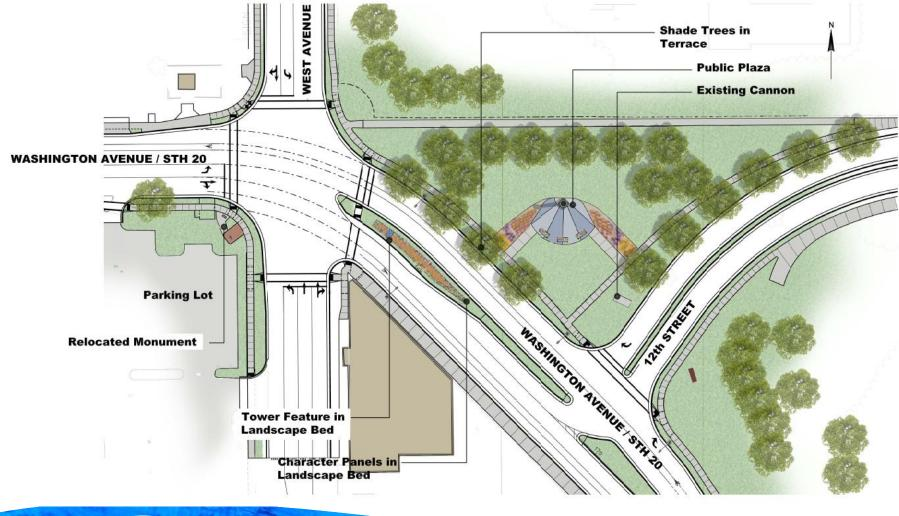





















Schedule

- § CAC Meeting 3 October 10, 2017
- § PIM 3 April 2019
- § Final PS&E May 1, 2019
- § Construction 2020 (Tentative)



WIS 20 Reconstruction

Questions and Comments?

